Cartographic Techniques: Raster data in multimedia atlases: benefits and challenges. Examples from the "Atlas of Switzerland – interactive"

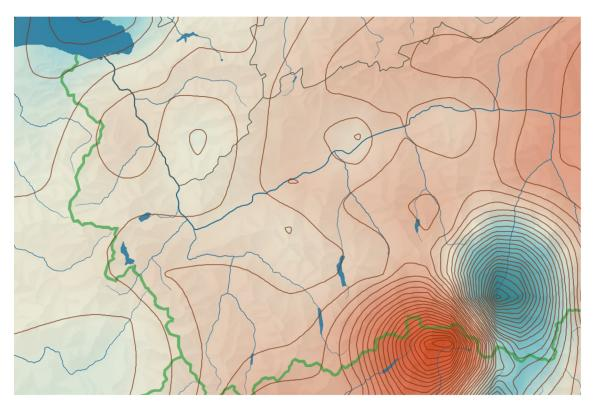


Figure 1. Mute Layer (isogonic contours overlying interpolated raster showing declination)




Figure 2. Panoramic view (interpolated raster showing distribution of population draped over a terrain model)

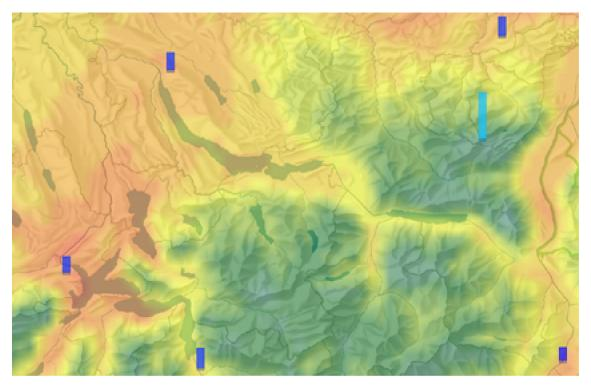


Figure 4. Example of vector data (gauging stations) integrated with raster data (precipitation) to produce contextually realistic, yet cartographic map.

## The following individuals made donations to CP in 2003. NACIS gratefully acknowledges their support.

L.J. Andreas Armando Boniche Barbara Fine Jim Fulmer Erin Gold John Hutchinson Christina Johnson Scott McEathron Douglas Norgord John Pound Muriel Strickland Edward Sullivan