Color Figures

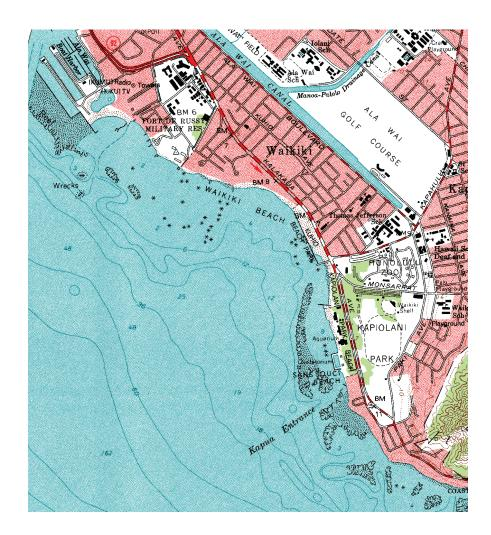
Indigenous Hawaiian Cartographer: In Search of Common Ground

66

Figure 1. United States of America. Printed with permission of the Hale Kuamo'o.



Figure 2. Section of the Honolulu 1980 Series U.S.G.S. 7.5-minute Topographic Quadrangle of Waikiki.



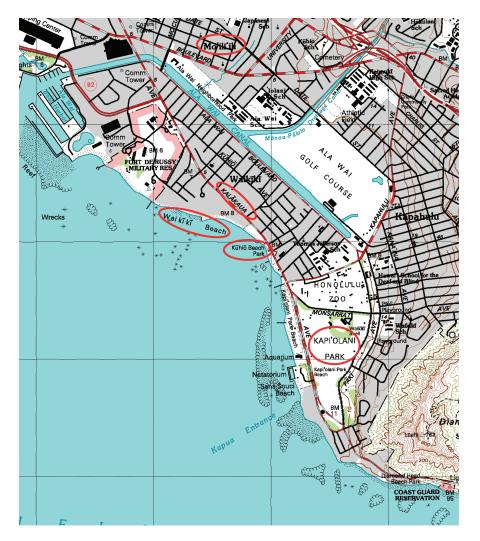


Figure 3. Section of the Honolulu 1980 Series U.S.G.S. 7.5-minute Topographic Quadrangle of Waikiki.

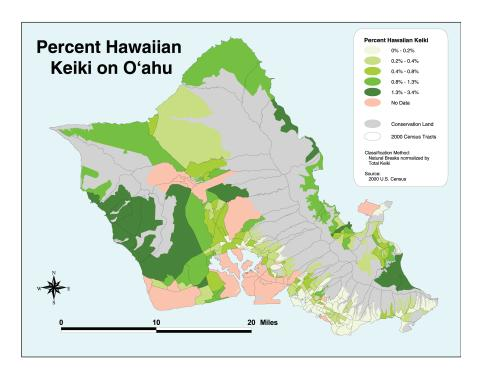


Figure 4. Percent Hawaiian children on O'ahu per 2000 census.