## Color Figures

## A Publishing History of John Mitchell's Map of North America Matthew H. Edney

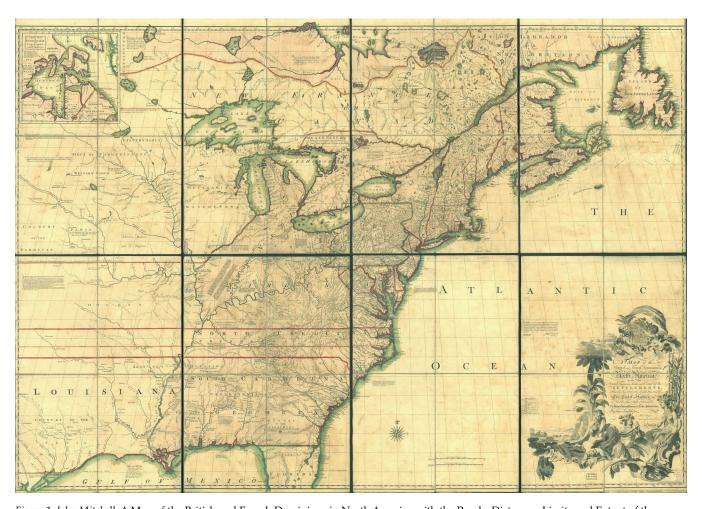


Figure 1. John Mitchell, A Map of the British and French Dominions in North America with the Roads, Distances, Limits and Extent of the Settlements, Humbly Inscribed to the Right Honourable The Earl of Halifax, And the other Right Honourable The Lords Commissioners for Trade and Plantations, engraved by Thomas Kitchin (London: Andrew Millar, 1755). Variant 1. 136cm x 195cm. Courtesy of the Geography and Map Division, Library of Congress (G3300 1755 M5 Vault).



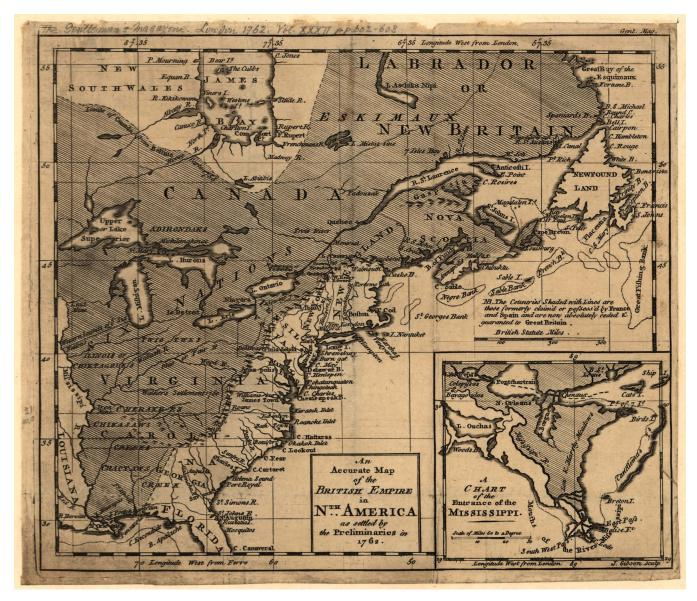


Figure 2. An Accurate Map of the British Empire in Nth. America as Settled by the Preliminaries in 1762, engraved by John Gibson, in The Gentleman's Magazine 32 (1762): 602-603. The shaded territory was that to be ceded by France and Spain to Great Britain. 21cm x 26cm. Courtesy of the Geography and Map Division of the Library of Congress (G3300 1762 .G5 Vault / Lowery no. 457).





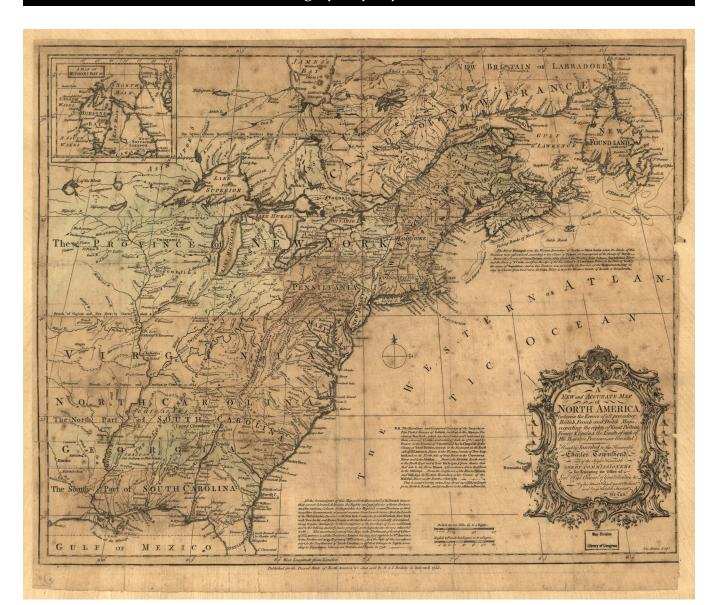


Figure 3. A New and Accurate Map of North America . . . Humbly Inscribed to the Honorable Charles Townshend one of the Right Honorable Lords Commissioners for Executing the Office of Lord High Admiral of Great Britain &c By his Most Obliged, most Obedient and Very Humble Servant Huske, engraved by Thomas Kitchin, in John Huske, Present State of North America (London: R. & I. Dodsley, 1755). 39cm x 49cm. Courtesy of the Geography and Map Division, Library of Congress (G3300 1755 H8 Vault).





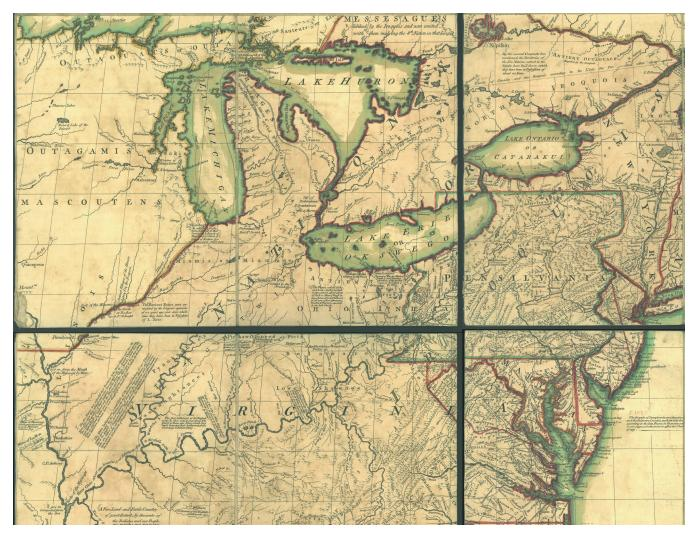


Figure 4a. Detail of the area of Lake Ontario and of political boundaries from first variant. Courtesy of the Geography and Map Division, Library of Congress (G3300 1755 M5 Vault and G3300 1774 .M5 Vault).







